Alaska's Offshore Oil and Gas: Progress and the Future

Alaska Resource
Development Council

John Goll MMS Alaska Regional Director

October 6, 2005







MMS Background: An Ocean & Mineral Agency

- The Outer Continental Shelf
 - off the coast beyond 3 miles
- Oil and Gas Leasing, Regulation, Monitoring, Inspections
- Sand, gravel, gold, and other minerals,
- Energy from wind, currents, waves





Environmental& TechnicalResearch

MUSKEG HEIGHTS
Peter Dunlap-Shohl









The Effects of Katrina and Rita





DOI Alaska Goals

- Increase <u>Access</u> to Prospective Lands
- Ensure Clarity of the <u>Permitting</u> Regimes
- Consider Reasonable <u>Incentives</u> Offshore



From December 12, 2002 Alliance Breakfast



3 E's

- Energy
- Economy
- Environment

- Nationwide
- Statewide
- Locally
- Opportunities for people
- Keeping the environment safe and available for local uses



Where Have We Been? The 5 Year Plan -- 2002-2007-- Alaska

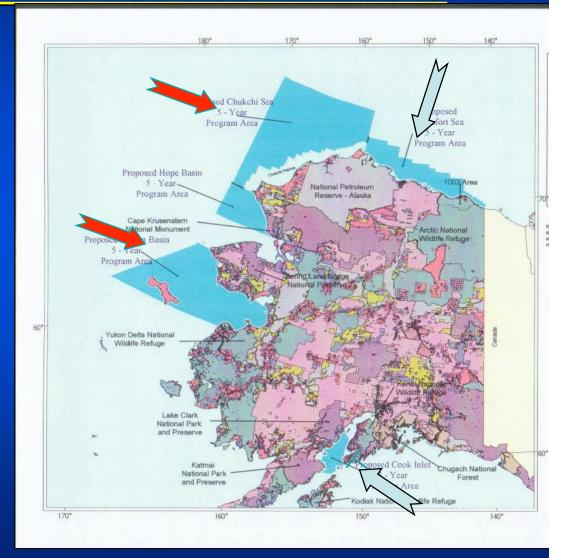
- Access
- **Keeping Options Open**
- **Traditional Sales**



- Beaufort Sea
- Cook Inlet
- Interest Based Sales

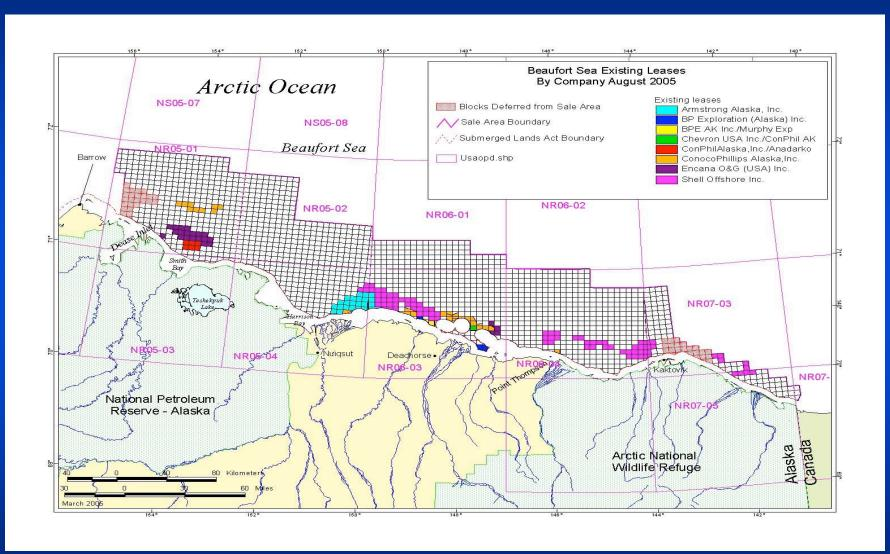


- Chukchi Sea/Hope Basin
- Norton Basin






Beaufort Sea – Sales 186 and 195





NSB/AEWC/ICAS

- 7 Points
 - Offshore activities and the bowhead subsistence hunt
 - Conflict Avoidance
 Agreements and the Good
 Neighbor Policy
 - Public Input
 - Oil Spill Risk Assessments
 - Cumulative Effects and the NSB Comprehensive Plan
 - Scientific Studies and Peer Review
 - Bowhead Whale Feeding Study
- MOA NV Kaktovik

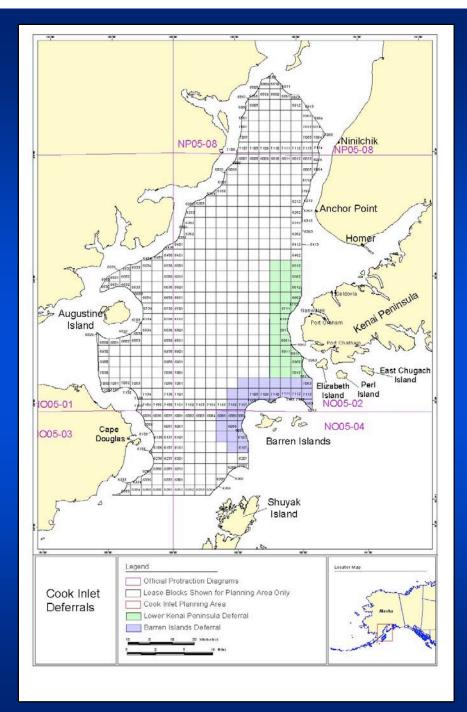






Cook Inlet

- No Takers
- Call this winter
- May 2007 ?





CANADA BASIN CHUKCHI BORDERLAND Con Chi HINGE LINE ARCTIC PLATFORM Russian Waters ARCTIC ALASKA BASIN (PALEOZOIC-MESOZOIC) EAGLE CREEK RANGE BROOKS EXPLANATION Red Dog BASE OF HOPE BASIN FILL WITHIN TEMPERATURES SUFFICIENT FOR OIL MAP LOCATION

The 5 Year Plan -- Alaska

Annual Calls

Keeping Options Open

Local Use (?)

Interest approach:

Chukchi/Hope
- 2 sales

Norton Basin

– gas for locals?





Taking to the Road





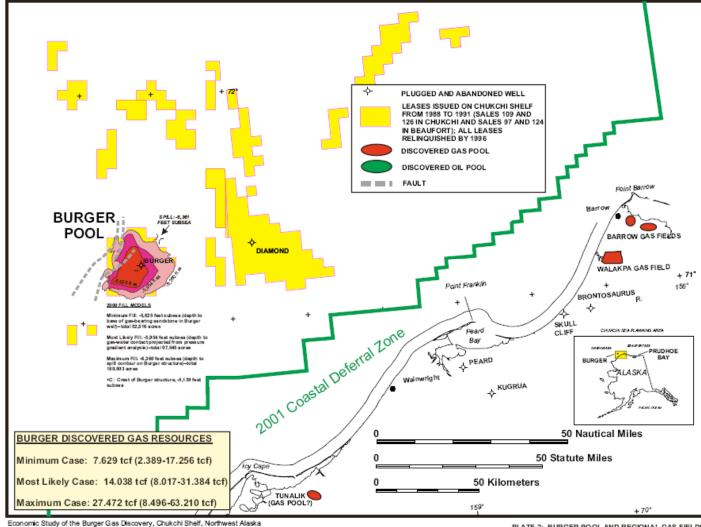
BURGER CONDITIONAL* DISCOVERED RESOURCES-YEAR 2000											
	Pool Area	Gas Resources (Tcf)			Condensate] (Mmb)						
Fill Model	(Acres)	F95	Mean	F05	F95	Mean	F05				
Minimum	52,516	2.389	7.629	17.256	107	393	925				
Most	97,545	4.335	14.038	31.384	203	724	1,700				
Likely											
Maximum	189,803	8.496	27.472	63.210	371	1,404	3,370				

BURGER GAS POOL, CHUKCHI SHELF

Chukchi Sale

Late 2007 -**Early 2008**

Pending 5 Year **Decisions**





Craig, J.D., And Sherwood, K.W., 2001 (rev. 2004), MMS-AKOCSR

PLATE 2: BURGER POOL AND REGIONAL GAS FIELDS



The Present and the Future



ConocoPhillips Cosmopolitan project; photo taken Sept. 29, 2001.

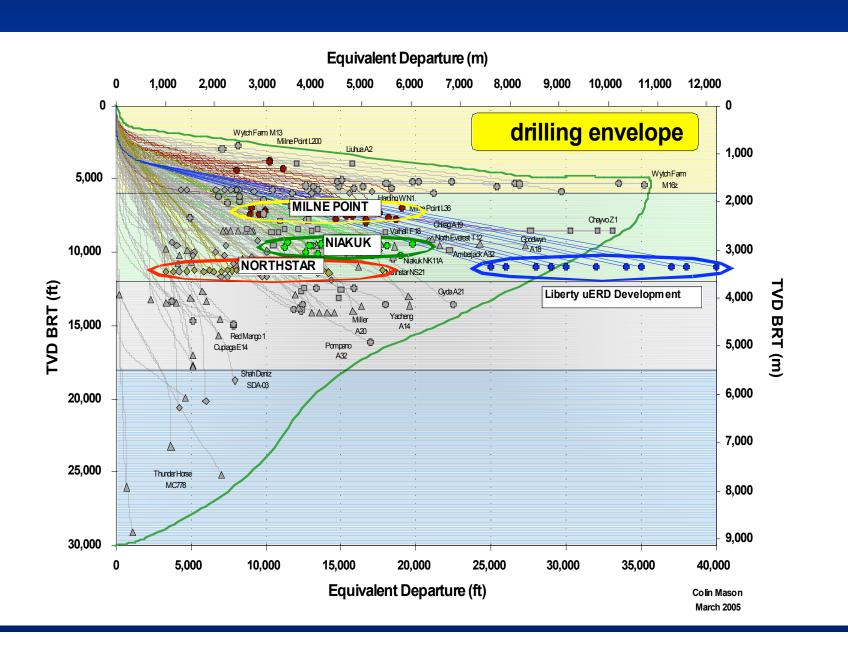




Seismic Surveys



Extended Reach Drilling at Liberty



The Future

- Beaufort Sea Sale 202 March 2007
- Cook Inlet 199 May 2007 (?)
- Chukchi Sea 193 Nov. 2007 (pending 5 Year)



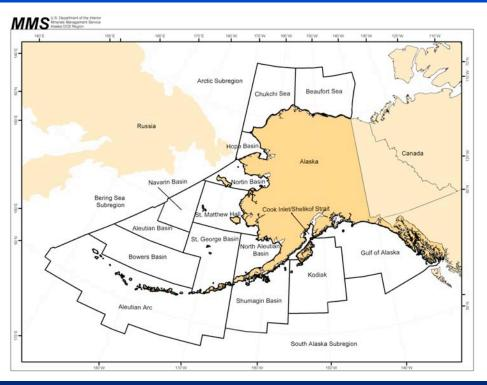
Alaska OCS Potential

(Risked, Undiscovered, Conventionally Recoverable) (MMS 2000 National Assessment)

	OIL	(Billion	Barrels)	Gas	(TCF)	
	95%	Mean	5%	95%	Mean	5%
Alaska OCS Total	<u>17</u>	<u>25</u>	<u>35</u>	<u>55</u>	<u>123</u>	<u>227</u>
Chukchi	9	15	25	14	60	154
Beaufort	4	7	12	13	32	63
Hope	0	0.1	0.3	0	3	11
Norton	0	0.05	0.2	0	3	6
Cook Inlet	0.3	0.8	1.4	0.7	1.4	2.5
N.Aleutian (2005)	0	0.8	2.5	0.4	9	23

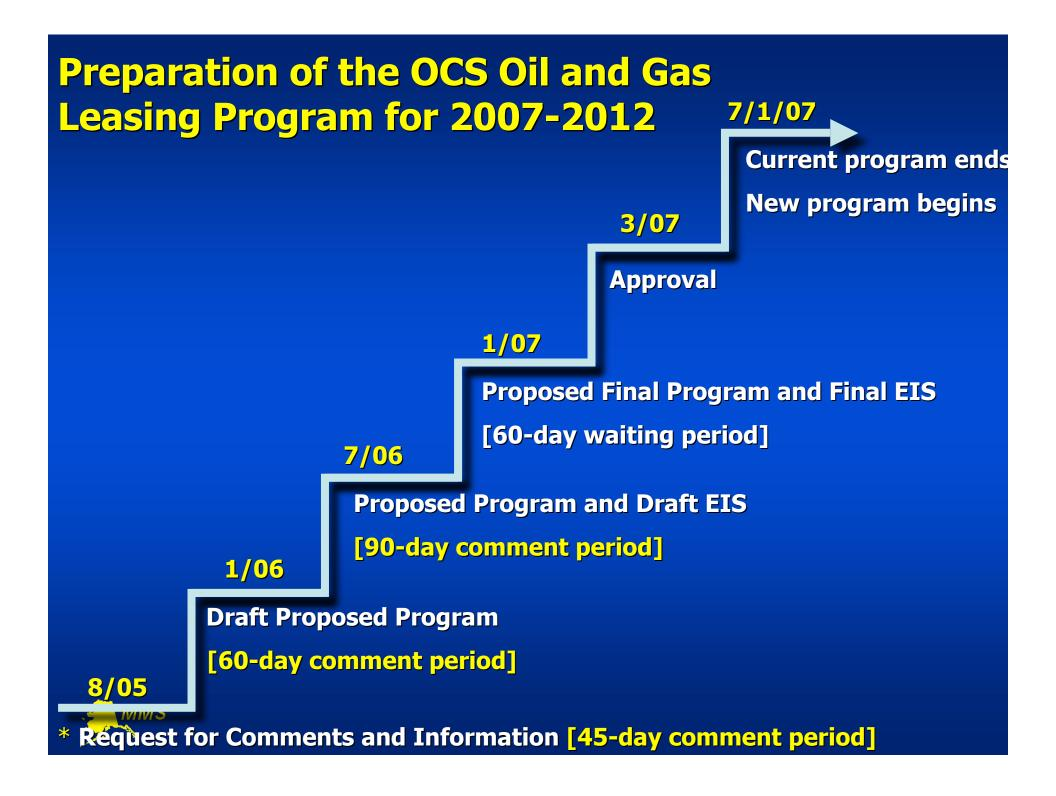
The Future: 2007-12 Five Year Plan

- Initial step:
 - Request for Information
 - Comments due Oct. 11



- What areas to consider for leasing?
 - Size, timing, and location
- Moratoria/withdrawal areas
 - Keep? Modify? Expand?
 - North Aleutian Basin?(Bristol Bay)
- Gas-only leasing?
- Keep "special interest" sales in Alaska?
- Drop restricted joint bidding in Alaska?





Comments

Mail should be sent to: 5-Year Program Manager 381 Elden Street, MS 4010 Herndon, VA 20170

E-mail – For 5 Year Program:

<u>fiveyrplcomments@mms.gov</u>

for EIS specific: fiveyreiscomments@mms.gov.

For more information,

MMS AK Region: 1-800-764-2627

www.mms.gov/alaska



